

# Water Monitoring Solutions



# Water is our most precious resource.

## And all our systems help you measure and protect it.

u les in

YSI and its divisions take great pride in designing, building, and servicing the high-precision instruments that help you collect accurate and reliable water quality and velocity data.

Our instruments and accessories are field-proven for applications such as:

Aquaculture Bridges & Dams Coasts & Estuaries Groundwater Lakes & Ponds Oceans Ports & Harbors Reservoirs Rivers & Streams Wastewater Wetlands

## Why YSI?

For 60 years, YSI has pioneered the development of high-quality instrumentation for use in natural waters.

#### Our technology saves you time:

Meeting the global need for improved environmental monitoring requires fewer technical personnel and a lower cost of ownership. YSI provides accurate sampling and turn-key monitoring solutions, equipment that is easy to use and install, and intuitive interfaces.

### Our reliability improves efficiency:

Successful monitoring efforts depend on accurate and defensible data. We deliver reliable instruments and continuously develop safeguards and system checks to ensure you obtain the highest-quality data as quickly as possible.

## Our employees understand your challenges:

Our staff has extensive field experience which helps them provide viable solutions and hands-on support for your monitoring challenges.

#### Our customers can reach us:

We have 17 global offices on 5 continents.

#### Contents

Sampling & Testing 4-5	
Sampling, Logging & Profiling6	,
Long-term Monitoring7	-
Continuous Monitoring & Control8	3
Velocity, Currents & Flow	
Hydrological Monitoring12	
Buoys & Integrated Systems 13-14	
Services15	5



**Quick Links** ysi.com/proplus ysi.com/proODO ysi.com/proOBOD

ysi.com/pro20 ysi.com/pro2030 ysi.com/pro30

## Sampling & Testing



#### **Professional Plus**

- Measures any combination of dissolved oxygen, pH, conductivity, ORP, ammonium, nitrate, chloride, salinity, total dissolved solids, barometric pressure, and resistivity
- Interval or single-event logging with 5,000 data set memory and 100 site list and file folder capabilities; GLP conforming data
- Features on-screen help, backlit display and keypad, userreplaceable cables and sensors, and autobuffer recognition
- Lab-grade pH and ORP and lab BOD also available



#### Optical **D**O

#### Pro20

- Choose between polarographic or galvanic DO sensors
- Interchangeable probes and cables reduce down-time
- Measures dissolved oxygen and temperature in lab and field
- Industry's quickest DO response saves you time
- One Touch Cal feature calibrates within seconds

#### Pro2030

- Choose between polarographic or galvanic DO sensors
- Interchangeable probes and cables reduce down-time
- Measures dissolved oxygen, conductivity, salinity, TDS, and temperature
- Automatically compensates DO for changes in salinity



#### Pro<sub>30</sub>

- Conductivity, salinity, specific conductance, TDS
- Proven, rugged fournickel electrode
- 3-year instrument and 2-year cable/probe warranty



#### **Data Manager Desktop Software**

- Free with ProPlus and ProODO
- Easy-to-use software to manage all data, set up instruments, or conduct real-time studies
- View graphical and tabular data
- USB connection powers the instrument

#### **Applications** Groundwater

Wastewater Aquaculture Surface water

#### **Parameters**

Temperature Dissolved oxygen pН ORP Conductivity Specific conductance Salinity Total dissolved solids Resistivity Barometric pressure Ammonium/ammonia Nitrate Chloride BOD

#### 800 897 4151 US +1 937 767 7241

- **ProODO**° • Non-consumptive optical DO luminescent method eliminates the need for stirring
- Expanded DO range of 0-500%
- Field-rugged userreplaceable cables in lengths up to 100 meters
- Digital technology stores cal data in the sensor so you can place it on any ProODO instrument

**ProOBOD<sup>™</sup> Probe** 

• Self-stirring optical

• Two-year warranty


• Extremely quiet

protects sensor

operation • Guarded cap

• No warm-up required

BOD probe



Groundwater

Wastewater

Aquaculture

Industrial

Surface water

**Parameters** 

Temperature Dissolved oxygen

Conductivity

Specific conductance

Total dissolved solids

**Barometric** pressure

pН

ORP

Level

Salinity

Resistivity

Ammonia Calcium

Chlorine

BOD

**Quick Links** ysi.com/photometers ysi.com/laboratory vsiecosense.com

# Sampling & Testing Colorimetry EcoSense

Laboratory



#### Single-Parameter **900 Chlorine**

• Measure chlorine (free and total)

#### 910 COD

 Measure COD (various ranges)



#### **Multiparameter** pHotoFlex STD

• Measures 85 tests

#### pHotoFlex pH

- Measures 138 tests plus pH with pH electrode
- COD Hardness Iron Nitrate Alkalinity and more

#### 800 897 4151 US +1 937 767 7241





#### **Photometers** 9300 & 9500

- 100+ tests, including hardness, ammonia, calcium, and nitrate
- IP-67 waterproof
- Non-hazardous reagents with long shelf life



#### Handhelds

- pH and mV
- 50-data set memory

#### **DO200A**

- DO and BOD
- IP-67 waterproof
- 50-data set memory

#### EC300A

- Conductivity, salinity and TDS
- IP-67 waterproof
- 50-data set memory



#### **Pen-Style** pH10A

- pH
- Auto-buffer recognition
- 1-, 2-, or 3-point calibration

#### ORP15A

- ORP (absolute or relative mV)
- 50-data set memory

#### **EC30A**

- Conductivity, salinity
- 1-year warranty
- IP-67 waterproof
- Lab grade pH, mV
- Auto-buffer recognition



#### MultiLab IDS

- 1-, 2-, or 3-channel meters
- Lab optical BOD, pH, ORP and conductivity



#### **Dissolved Oxygen** & BOD 5000 & 5100

• Lab standard for DO and BOD • Auto-Cal function

#### Conductivity 3100 and 3200

- High-precision
- electrodes with
- temperature sensors
- Simple to advanced

## pН

- pH1200



- IP-67 waterproof



Quick Links ysi.com/sondes ysi.com/castaway

## Sampling, Logging & Profiling

#### **Applications**

Short-term studies Lake & stream sampling Groundwater wells Tide gauge measurements Water level Sound velocity profiles Saltwater intrusion Hydrographic surveying Coastal research Fisheries

#### Parameters

Conductivity Temperature Depth Vented level pH ORP Dissolved oxygen Turbidity Nitrate Ammonium Chloride Salinity Sound speed

#### 800 897 4151 US +1 937 767 7241



 Designed for spot sampling level measurements and tide gauge measurements

#### 600R

- Conductivity and temperature sensors and options to add pH and Rapid Pulse™ dissolved oxygen
- Ideal for large monitoring programs and educational applications

#### 600XL and 600XLM sondes

- Ideal for water level monitoring, ground water and surface water monitoring
- Includes DO, temperature, and conductivity sensors and options to add pH or pH/ORP, depth, and vented level
- XLM has batteries for unattended, *in situ* monitoring

#### 650MDS

Multiparameter Display System

- Connects to any 6-Series multiparameter instrument
- Easily log real-time data, calibrate, and set up sondes for deployment
- Upload data to a PC
- Optional barometer and GPS interface

#### 600XL/600XLM V2 sondes

- Ideal for water level monitoring, ground water and surface water monitoring
- Includes DO, temperature, and conductivity sensors and options to add pH or pH/ORP, depth, and vented level
- Includes one optical sensor port for dissolved oxygen, blue-green algae, chlorophyll, rhodamine, or turbidity
- XLM has batteries for unattended, *in situ* monitoring



#### CastAway<sup>®</sup>-CTD

- 5 Hz response and sampling rate
- Accurate to 0.1 PSU, 0.05°C
- Internal GPS
- Bluetooth wireless data download
- No user calibration required
- No tools, computers or cables required



Quick Links ysi.com/sondes EXOwater.com

## Long-term Monitoring



#### Applications

Continuous monitoring Source water Lake profiling Dredging Underway sampling PAR studies Algal bloom monitoring Coastal studies Saltwater intrusion

#### **Parameters**

Conductivity Temperature Dissolved oxygen Chlorophyll Blue-green algae Turbidity Rhodamine Depth Vented level PAR pH ORP fDOM

#### 6600 V2 sonde

- Large sensor payload capability
- and long battery life
  Choose between 2 and 4 optical ports for dissolved ovverent
- for dissolved oxygen, blue-green algae, chlorophyll, rhodamine, and turbidity
- Also available with a pH wiping system

#### 6920 V2 sonde

- Economical, 15-parameter logging system
- Battery powered for long-term, *in situ* moni-toring and profiling
- Choose between 1 and 2 optical ports

#### 6000MSV2 sonde

- Perfect for applications such as turbidity or oxygen monitoring
- Accepts 1 optical sensor as well as conductivity, temperature, and depth

#### 6820 V2 sonde

- Cost-effective sampling system with up to 15parameter reporting capability
- Ideal for profiling and spot-checking
- Choose between 1 and 2 optical ports



#### EXO1 sonde

- Surface and groundwater monitoring down to 250 m (828 ft)
- Bluetooth wireless communication
- Quick and easy calibration of multiple sensors
- Welded titanium sensors including conductivity, dissolved oxygen, fDOM, pH, ORP, turbidity, and total algae

#### EXO2 sonde

- CTD plus 3-5
- additional sensorsCoastal and marine
- monitoring down to 250 m (828 ft)
- Seamless integration and "daisy chaining" into monitoring systems
- Flexible sensor payload/configurations
- Welded titanium sensors
- Antifouling wiper helps to extend deployments to more than 90 days



monitoring

and control

**Parameters** 

Conductivity

Temperature

pН

ORP

TSS

Salinity

Nitrate

COD

BOD

DOC

SAC

TOC

Potassium

Turbidity

Ammonium

**Dissolved Oxygen** 

**Fisheries** 

Wastewater process

Aquaculture monitoring

Quick Links ysi.com/IQSN2020 ysi.com/aquaculture ysi.com/wastewater

ysi.com/5200 ysi.com/5400 ysi.com/5500D

## Continuous Monitoring & Control Wastewater Aquaculture





- Process monitoring for up to 20 parameters
- Change or move parameters at any time
- 3-year warranty
  1 cable for power
- 1 cable for power and communications Up to 48 output
- channels • Control pumps,
- blowers and more
  Simple, modular system
- Communications via modem, MODBUS, RS-232, Bluetooth wireless technology
- Use compatible modules without extra wiring

#### UV-VIS

- Measure nitrate, TSS, COD, TOC, DOC, BOD, SAC
- Uses UltraClean technology to prevent fouling

#### FDO

 Optical dissolved oxygen



IFL • Interface sludge level

- VisoSolid/VisoTurb
- TSS and turbidity

Other sensor options and multiple accessories available




#### 5500D/5400 Monitor

- MultiDO monitors using optical DO technology (5500D) or galvanic technology (5400)
- Control multiple set points for DO
- Email and SMS alarms
- Event logging records conditions, calibrations and more
- Network up to 32 instruments

#### 5200A Monitor

- Multiparameter
- monitor: DO,
- temperature,
- conductivity, pH, ORP, salinity
- Sammy Notwork up to
- Network up to 32 instruments
- Ethernet TCP/IP or wireless
- communication
- Email and SMS alarmsConditional feed timer
- with Feed Smart® software • Monitor and control
- Monitor and control one tank or a whole operation



#### **AquaViewer App**

- Download from the App Store
- Continuously view facility water quality data

#### 800 897 4151 US +1 937 767 7241



Currents

Discharge

Tide level

Flumes

Waves

Flow/low flow

Sediment transport

Near-shore monitoring

Bottom boundary

Quick Links sontek.com/oceanography.html sontek.com/laboratory.html

## Velocity, Currents & Flow



#### ADPs (Acoustic Doppler Profilers)

- Rugged, multi-purpose current profilers
- Configure for real-time monitoring and autonomous deployment
- Profiling to 200 meters
- Options for bottom tracking, directional waves, and integrated external sensors



#### HydroSurveyor

- Collect bathymetric, water column velocity profile, and acoustic bottom tracking as part of hydrographic survey
- Includes ADP platform and powerful data collection software
- Water sound speed corrections interpolated in space and time when bundled with CastAway-CTD



#### Argonaut<sup>°</sup>-XR

- Affordable and easyto-use current profiler
- Automatically adjusts sampling volume with changing tide level or river stage
- Bottom-mounted for near-shore deployments
- Wave height and spectra



#### Argonaut<sup>°</sup>-MD

- Oceanographic singlepoint current meter for deployments up to one year
- Clamps directly to mooring line or use cage
- Standard compass/tilt and temperature sensors, and optional pressure and conductivity sensors



#### MicroADV

- Three-axis velocity measurement for hydraulics research in labs
- Sampling rates up to 50 Hz; sampling volume 0.09 cc
- Excellent for low-flow and turbulence studies



#### **ADVOcean**

- Rugged ADV for hostile environments such as surf zone
- 3-dimensional velocity measurement
- Hydra version for autonomous deployment includes compass/tilt sensor, pressure sensor, and optional external sensors



Stream indexing

Real-time flow

Irrigation

Discharge calculation

Wastewater effluent

Quick Links sontek.com/hydrology.html

## Velocity, Currents & Flow



#### Argonaut<sup>®</sup>-ADV • Single-point,

- shallow-water flow monitoring
- Rugged ADV head and internal battery pack for autonomous deployment
- Ideal for streams, marshes, lakes, and water treatment facilities



#### Argonaut<sup>°</sup>-SL

- 2D, side-looking velocity, level, and flow meter
- Calculates flow/discharge via theoretical or index-velocity ratings
- Installs on side of river or open channel for easy access and quick maintenance
- Measures remotely, avoiding flow interference from piers or pilings



#### SonTek-IQ

- Specificall designed for open channels
- Velocity profiles in three dimensions with cells as small as 2 cm (0.8 in)
- Robust measurements in complex flow conditions
- Velocity, level, flow and total volume ranging from 0.3-16 ft (0.09-5 .0 m)
- Outputs: SDI-12, Modbus, 4-20 mA, ASCII and RS-232



#### SonTek-IQ Pipe

- Designed for closed conduits
- Velocity profiles in three dimensions with cells as small as 2 cm (0.8 in)
- Robust measurements in complex flow conditions
- Velocity, level, flow and total volume in pipes with diameter between 1.5-16 ft (0.45-5 .0 m)
- Outputs: SDI-12, Modbus, 4-20 mA, ASCII and RS-232

+1 858 546 8327



Stream indexing

Real-time flow

Irrigation

Discharge calculation

## Velocity, Currents & Flow



#### RiverSurveyor

- Accurately measures discharge from moving boats
- Computes complete
   3-D velocity profile and bathymetric channel cross-section in minutes
- Optional tethered platform for measurements from bridges
- Features multifrequency velocity beams for robust bottom tracking and vertical beam for precise bathymetric surveying
- Internal DGPS with RTK option
- Embedded echosounder



#### FlowTracker Handheld ADV

- Wading discharge or velocity measurements in streams, weirs, flumes, and open channels
- Easily attaches to top-setting wading rod
- SmartQC for instant feedback on data quality
- Supports multiple river discharge methods and current velocity measurements
- Output data directly into FlowPack
- Multi-language



#### FlowPack Software

- Store flow, velocity, and stage measurements in one software
- Generate velocityindex ratings and comprehensive reports



#### **Flow Display**

- Options for 4-20 mA outputs
- Connect to the SonTek-IQ and read flow data in the field without connecting to a laptop



**Quick Links** waterlog.com

## Hydrological Monitoring



#### Storm 3 **Browser-based** Datalogger

- Simple and intuitive browser-based GUI
- GUI works on PCs, laptops, tablets and smart phones
- Direct (USB) or Wi-Fi connection
- Linux-based OS



#### H-522+ DCP Data Collection Platform with **Integrated Satellite** Transmitter

- Satellites supported: GOES/METEOSAT/ INSAT
- Menu-driven setup
- Integral GPS with random and self-timed transmissions
- Upgradable to future protocols such as NOAA/NESDIS V2.0



#### H-3600 Series Radar Sensor

- Non-contact level measurement replaces stilling wells and other infrastructure
- Less maintenance than
- Measurement range up to 230 ft (70 m)



#### System 5000 Datalogger

- Easy-to-read color display with LED backlight and touch screen
- Built-in graphical user interface
- LINUX-based operating system
- 256 MB internal data logging memory (expandable to 4 GB)



#### H-2221 **High Data Rate** Satellite Transmitter

- Highest accuracy radio for reliable satellite transmissions in
- extreme environments • Supports 100, 300 and
- 1200 BPS (GOES) • Menu-driven setup
- Low standby power
- Integral GPS with random and set-timed transmissions
- Upgradable to protocols such as NESDIS V2.0



#### H-340-SDI **Tipping Bucket Rain** Gauge

- Magnetic reed switch sensor
- 0.01" or 0.2mm tip versions available
- SDI-12 output



#### H-3553 Self-contained **Bubbler**

- Bubbler/pressure sensor in one unit
- Built-in display version
- Depths to 115 ft (35 m)
- No needle valve or diaphragm problems
- Automatic or manual controlled purge up to 90 psi
- Purge sustain feature
- Dependable mass flow rate control
- Nitrogen tank not required



#### H-3342 **Absolute Shaft** Encoder

- Absolute, optical encoder preserves correct position even if power is lost
- Accuracy 0.00024 ft
- Built-in display with "Push to Read" button
- SDI-12, 4-20 mA outputs

- +1 435 735 2212 12
- Not susceptible to
- damage from debris
- tide and stage sensors

#### H-3123 **Submersible Pressure Sensor**

- 0.02% FSO accuracy
- SDI-12 output
- Measurement transmitted digitally over long cable
  - lengths without error • Vented pressure sensor

## **Applications**

Water level monitoring Dams and bridges Reservoir and tanks Remote data delivery Real-time alerts



Quick Links ysisystems.com

## Integrated Systems



#### Environmental Monitoring Modules

• **Coastal Buoys** for high energy environments and large sensor payloads

- Proven design deployed around the world
- Standard wave, current, and water quality solution without customization
- In-house design and manufacturing for solutions with alternative telemetry, prototype instruments, larger hulls, and custom software solutions
- Engineered with oceanographic-grade materials



- Inland Buoys for lakes and rivers
- Can be deployed by several people in small watercraft
- Designed for years of reliable operation
- Tamper- and vandal-resistant for public areas
- Batteries situated to lower center of gravity

#### PISCES

- Mobile, towable monitoring platform for river and highcurrent applications
- Meteorological sensor and current meter options
- Easy to deploy
- Options for multi-depth sampling and flow-through cell configuration



- Small Buoy for short-term, project-based deployments
- Integral deployment tube protects multiparameter water quality sonde
- Submersible rechargeable battery pack acts as buoy ballast weight
- One base station collects data from network of buoys
- Easily deployable



Applications Baseline studies

Dredging Emergency response Fisheries Non-point source/TMDL Point source/discharge Stormwater & CSO Source water Lakes Estuaries Bays Continental shelf

#### Parameters

Water quality MET Currents Nutrients PAR Hydrocarbons



**Real-time alerts** 

Bottom mapping

Drinking water intake

Aquaculture

Discharge

**Parameters** 

Water quality

MET

Currents

Nutrients

Bathymetry

Side-scan sonar

Remote data delivery

Reservoir monitoring

Algal bloom monitoring

Quick Links ysisystems.com ysi.com/ecomapper

## Integrated Systems



#### Vertical Profiling Systems

- Monitor water quality at various depths
- Continuously monitor stratification and mixing without trips to the field
- Detect short-term events-storms, sediment transport, algal blooms --in water column
- Automated, unattended profiling helps track changes with complete data set
- Reduce equipment maintenance by using one sonde to profile entire water column
- Buoy and pontoon platform options

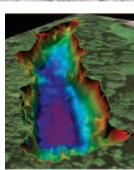
#### EcoNet™

- Delivers remote data to web or workstation
- Automated data reports, alarms, and alerts
- No programming necessary; changes made through graphic interface
- Add up to 15 sensors and more than 50 parameters to a single station
- Simplifies network with hosting, delivery, reporting, and maintenance services from single supplier



#### EcoMapper™

- Autonomous underwater vehicle with remote control
- Deployable by one person
- High-resolution mapping of water quality, current, and bathymetry over large areas
- Easy-to-use mission planning software
- Triple frequency sidescan sonar
- 6/10 beam Doppler velocity log
- Iridium tracking capabilities
- 100 meter max rating



#### 877 392 9950 US +1 727 565 2201



Quick Links ysisystems.com ysiservices.com

## Services



## We can partner with you to provide:

- Project definition
- Site evaluation
- Systems design
- Integration and testing
- Construction and installation
- On-site training
- Data collection and delivery
- Extended support and service contracts
- Project management
- Rental





#### SeaKeeper 1000<sup>™</sup>

- Automated underway sampling system on ship
- No crew interaction needed
- Actively contribute to environmental and climate research
- Satellite communication from anywhere in the world
- YSI installs and maintains the system

877 392 9950 US +1 727 565 2201

## What can Xylem do for you?

We're 12,500 people unified in a common purpose: creating innovative solutions to meet our world's water needs. Developing new technologies that will improve the way water is used, conserved, and re-used in the future is central to our work. We move, treat, analyze, and return water to the environment, and we help people use water efficiently, in their homes, buildings, factories and farms. In more than 150 countries, we have strong, long-standing relationships with customers who know us for our powerful combination of leading product brands and applications expertise, backed by a legacy of innovation.

For more information on how Xylem can help you, go to www.xyleminc.com





SonTek/YSI 9940 Summers Ridge Rd San Diego, CA 92121 Tel +1 858 546 8327 inquiry@sontek.com www.sontek.com

WATER LOG.

Design Analysis Associates

75 West 100 South

Tel +1 435 753 2212

daa@daa-utah.com

www.waterlog.com

Logan, UT 84321



YSI Incorporated 1700/1725 Brannum Lane Yellow Springs, Ohio 45387 Tel +1 937 767 7241 environmental@ysi.com www.ysi.com

YSI Integrated Systems & Services 9843 18th Street North, Suite 1200 St. Petersburg, FL 33716 Tel +1.727.565.2201 systems@ysi.com www.ysisystems.com

All trademarks are owned by Xylem Inc. or one of its subsidiaries unless otherwise noted. © 2013 Xylem, Inc. E58-07 0113 Printed in the USA

#### **ECO CALCULATIONS REPORT** YSI Inc. saved the following resources by using Neenah Environment paper made with a minimum of 30% postconsumer fiber and 100% renewable electricity. trees energy greenhouse waste water solid waste gas 324.09 lbs 0.5 mil 258 gal 43 lbs 1 BTUs CO<sub>2</sub>